WATER WORKS SECOND ADDITION

KNOW ALL MEN BY THESE PRESENTS: That the Board of Water Commissioners of the City of Saint Paul, a Minnesota municipal corporation, owner of the following described property situated in the City of Little Canada, County of Ramsey, State of Minnesota:

Those parts of Block 7 and Block 10, and those parts of vacated Fifth Street, vacated Fourth Street, vacated Third Street, vacated Middle Street, and vacated alleys accrued thereto, all in Rice Street Motor Line Addition, Ramsey County, Minnesota, lying east of the following described line:

Commencing at the intersection of the center line of said vacated Fifth Street and the west line of the Southwest Quarter of Section 31, Township 30, Range 22, Ramsey County, Minnesota; thence on an assumed bearing of North 89 degrees 40 minutes 12 seconds East, along said center line, 280.30 feet, to the point of beginning of the line to be described; thence South 3 degrees 00 minutes 55 seconds West 21.86 feet; thence South 36 degrees 16 minutes 31 seconds West 37.82 feet; thence South 4 degrees 28 minutes 30 seconds West 25.96 feet; thence South 41 degrees 37 minutes 10 seconds West 28.78 feet; thence South 1 degree 16 minutes 22 seconds West 52.22 feet; thence South 5 degrees 27 minutes 48 seconds East 34.71 feet; thence South 18 degrees 30 minutes 36 seconds East 21.34 feet; thence South 43 degrees 57 minutes 50 seconds East 99.32 feet; thence South 15 degrees 26 minutes 58 seconds West 24.78 feet; thence South 22 degrees 29 minutes 03 seconds East 32.23 feet; thence South 23 degrees 38 minutes 01 second West 83.41 feet; thence South 16 degrees 58 minutes 07 seconds West 96.76 feet; thence South 6 degrees 30 minutes 24 seconds West 38.74 feet; thence South 22 degrees 59 minutes 12 seconds West 54.05 feet, to Point B 14, Minnesota Department Of Transportation Right Of Way Plat No. 62-15, Ramsey County, Minnesota; thence South 47 degrees 04 minutes 24 seconds West, along a line drawn from said Point B 14 to Point B 13, of said Minnesota Department Of Transportation Right Of Way Plat No. 62-15, a distance of 22.94 feet, to the west line of Lot 19, Block 10, of said Rice Street Motor Line Addition; thence South 0 degrees 35 minutes 36 seconds East, along said west line of Lot 19 and its southerly extension, 32.14 feet, to the center line of said vacated Third Street, and there terminating, except the 2 following described parcels:

- Parcel 1. Parcel 84, Minnesota Department Of Transportation Right Of Way Plat No. 62—15, Ramsey County, Minnesota.
- Parcel 2. That part of said vacated Third Street accruing to Parcel 84, Minnesota Department Of Transportation Right Of Way Plat No. 62—15, Ramsey County, Minnesota.

And

Blocks 8, 9 and 12, and those parts of vacated Fifth Street, vacated Fourth Street, vacated Third Street, vacated Second Street, vacated Middle Street and vacated alleys accrued thereto, all in Rice Street Motor Line Addition, Ramsey County, Minnesota;

And

Those parts of Block 13 and Block 14 and those parts of vacated Second Street, vacated Middle Street, and vacated alleys accrued thereto, all in Rice Street Motor Line Addition, Ramsey County, Minnesota, described as follows:

Commencing at a point on the west line of the Southwest Quarter of Section 31, Township 30, Range 22, Ramsey County, Minnesota, 400.00 feet north from the southwest corner of said Southwest Quarter of Section 31; thence on an assumed bearing of North 89 degrees 40 minutes 12 seconds East, parallel with the south line of said Southwest Quarter of Section 31, a distance of 1103.36 feet, to the west line of the Saint Paul Water Works right of way; thence North 6 degrees 43 minutes 16 seconds East, along said west line of Saint Paul Water Works right of way. 320.66 feet, to its intersection with the center line of said vacated Second Street; thence South 89 degrees 40 minutes 12 seconds West, along said center line of vacated Second Street, 121.95 feet, to the point of beginning of the land to be described; thence South 27 degrees 25 minutes 06 seconds West 49.36 feet; thence South 32 degrees 16 minutes 04 seconds West 78.89 feet; thence South 45 degrees 17 minutes 08 seconds West 42.57 feet; thence South 63 degrees 13 minutes 04 seconds West 53.06 feet; thence South 81 degrees 37 minutes 58 seconds West 117.51 feet; thence South 87 degrees 22 minutes 50 seconds West 131.50 feet; thence North 84 degrees 18 minutes 24 seconds West 39.62 feet; thence South 87 degrees 51 minutes 35 seconds West 79.53 feet; thence North 78 degrees 12 minutes 55 seconds West 45.68 feet; thence North 83 degrees 46 minutes 01 second West 76.26 feet; thence North 73 degrees 18 minutes 08 seconds West 40.48 feet; thence North 60 degrees 04 minutes 35 seconds West 15.12 feet; thence North 41 degrees 29 minutes 11 seconds West 16.15 feet; thence North 49 degrees 27 minutes 08 seconds East 67.22 feet; thence North 56 degrees 58 minutes 38 seconds East 46.20 feet; thence North 33 degrees 23 minutes 43 seconds East 36.10 feet: thence North 1 degree 36 minutes 53 seconds West 35.29 feet, to said center line of vacated Second Street; thence North 89 degrees 40 minutes 12 seconds East, along said center line of vacated Second Street, 583.39 feet, to the point of beginning.

And that DaVern, Inc., a Minnesota corporation, owner of the following described property situated in the City of Little Canada, County of Ramsey, State of Minnesota:

Those parts of Block 7 and Block 10, and those parts of vacated Fifth Street, vacated Fourth Street, vacated Third Street, and vacated alleys accrued thereto, all in Rice Street Motor Line Addition, Ramsey County, Minnesota, lying west of the following described line:

Commencing at the intersection of the center line of said vacated Fifth Street and the west line of the Southwest Quarter of Section 31, Township 30, Range 22, Ramsey County, Minnesota; thence on an assumed bearing of North 89 degrees 40 minutes 12 seconds East, along said center line, 280.30 feet, to the point of beginning of the line to be described; thence South 3 degrees 00 minutes 55 seconds West 21.86 feet; thence South 36 degrees 16 minutes 31 seconds West 37.82 feet; thence South 4 degrees 28 minutes 30 seconds West 25.96 feet; thence South 41 degrees 37 minutes 10 seconds West 28.78 feet; thence South 1 degree 16 minutes 22 seconds West 52.22 feet; thence South 5 degrees 27 minutes 48 seconds East 34.71 feet; thence South 18 degrees 30 minutes 36 seconds East 21.34 feet; thence South 43 degrees 57 minutes 50 seconds East 99.32 feet; thence South 15 degrees 26 minutes 58 seconds West 24.78 feet; thence South 22 degrees 29 minutes 03 seconds East 32.23 feet; thence South 23 degrees 38 minutes 01 second West 83.41 feet; thence South 16 degrees 58 minutes 07 seconds West 96.76 feet; thence South 6 degrees 30 minutes 24 seconds West 38.74 feet; thence South 22 degrees 59 minutes 12 seconds West 54.05 feet, to Point B 14, Minnesota Department Of Transportation Right Of Way Plat No. 62-15, Ramsey County, Minnesota; thence South 47 degrees 04 minutes 24 seconds West, along a line drawn from said Point B 14 to Point B 13, of said Minnesota Department Of Transportation Right Of Way Plat No. 62-15, a distance of 22.94 feet, to the west line of Lot 19, Block 10, of said Rice Street Motor Line Addition; thence South 0 degrees 35 minutes 36 seconds East, along said west line of Lot 19 and its southerly extension, 32.14 feet, to the center line of said vacated Third Street, and there terminating, except the 3 following described parcels:

- Parcel 1. Parcel 84, Minnesota Department Of Transportation Right Of Way Plat No. 62-15, Ramsey County, Minnesota.
- Parcel 2. Those portions of said vacated streets accruing to Parcel 84, Minnesota Department Of Transportation Right Of Way Plat No. 62—15, Ramsey County, Minnesota.
- Parcel 3. That part of the north half of vacated Third Street, Rice Street Motor Line Addition, Ramsey County, Minnesota, lying west of a line drawn from Point B7 to Point B13, Minnesota Department Of Transportation Right Of Way Plat No. 62—15, Ramsey County, Minnesota, and lying south of a line drawn from said Point B7 to Point B6, of said Minnesota Department Of Transportation Right Of Way Plat No. 62—15.

And that Fratt's Land Company, a partnership under the laws of the State of Minnesota, owner of the following described property situated in the City of Little Canada, County of Ramsey, State of Minnesota:

That part of the south 400.00 feet of the Southwest Quarter of Section 31, Township 30, Range 22, Ramsey County, Minnesota, lying west of the Saint Paul Water Works right of way, lying north of the 100.00 foot wide Burlington Northern Railroad Company right of way, and lying east of Parcel 84, Minnesota Department Of Transportation Right Of Way Plats No. 62—14 and No. 62—15, Ramsey County, Minnesota;

And

Those parts of Block 13 and Block 14 and those parts of vacated First Street, vacated Second Street, vacated Middle Street, and vacated alleys accrued thereto, all in Rice Street Motor Line Addition, Ramsey County, Minnesota, described as follows:

Commencing at a point on the west line of the Southwest Quarter of Section 31, Township 30, Range 22, Ramsey County, Minnesota, 400.00 feet north from the southwest corner of said Southwest Quarter of Section 31; thence on an assumed bearing of North 89 degrees 40 minutes 12 seconds East, parallel with the south line of said Southwest Quarter of Section 31, a distance of 192.30 feet, to the most easterly lines of Parcel 84, Minnesota Department Of Transportation Right Of Way Plats No. 62-14 and No. 62-15, Ramsey County, Minnesota, being the point of beginning of the land to be described; thence continuing North 89 degrees 40 minutes 12 seconds
East 911.06 feet, to the west line of the Saint Paul Water Works right of way; thence North 6 degrees
43 minutes 16 seconds East, along said west line of the Saint Paul Water Works right of way, 320.66 feet, to its intersection with the center line of said vacated Second Street; thence South 89 degrees 40 minutes 12 seconds West, along said center line of vacated Second Street, 121.95 feet; thence South 27 degrees 25 minutes 06 seconds West 49.36 feet; thence South 32 degrees 16 minutes 04 seconds West 78.89 feet; thence South 45 degrees 17 minutes 08 seconds West 42.57 feet; thence South 63 degrees 13 minutes 04 seconds West 53.06 feet; thence South 81 degrees 37 minutes 58 seconds West 117.51 feet; thence South 87 degrees 22 minutes 50 seconds West 131.50 feet; thence North 84 degrees 18 minutes 24 seconds West 39.62 feet; thence South 87 degrees 51 minutes 35 seconds West 79.53 feet; thence North 78 degrees 12 minutes 55 seconds West 45.68 feet; thence North 83 degrees 46 minutes 01 second West 76.26 feet; thence North 73 degrees 18 minutes 08 seconds West 40.48 feet; thence North 60 degrees 04 minutes 35 seconds West 15.12 feet; thence North 41 degrees 29 minutes 11 seconds West 16.15 feet; thence North 49 degrees 27 minutes 08 seconds East 67.22 feet; thence North 56 degrees 58 minutes 38 seconds East 46.20 feet; thence North 33 degrees 23 minutes 43 seconds East 36.10 feet; thence North 1 degree 36 minutes 53 seconds West 35.29 feet, to said center line of vacated Second Street; thence South 89 degrees 40 minutes 12 seconds West, along said center line of vacated Second Street, 337.86 feet, to its intersection with a line drawn from Point B10 to Point B11, of said Minnesota Department Of Transportation Right Of Way Plat No. 62-15; thence South 16 degrees 37 minutes 38 seconds East, along said line, 271.51 feet; thence southerly along said most easterly lines of Parcel 84, along an arc drawn from Point B11 to Point B424, of said Minnesota Department Of Transportation Right Of Way Plat No. 62-15, concave to the west, having a central angle of 0 degrees 53 minutes 13 seconds, a radius of 3869.83 feet and an arc distance of 59.91 feet, to the point of beginning.

Have caused the same to be surveyed and platted as WATER WORKS SECOND ADDITION.

witness whereof said Board of Water Commissioners of the City of Sain Minnesota municipal corporation, has caused these presents to be signed oper officers this, 199_2.	nt Paul, ed by its
gned: Board of Water Commissioners of the City of Saint Paul.	, its Mesident
Janet Lindgren	, its Secretary
	, its Fixmial Gervices
witness whereof said DaVern, Inc., a Minnesota corporation, is caused these presents to be signed by its proper ficers this, 1999.	
	, its <i>PRE</i> 3
Laderne & Ricele	, its Sec/Treas
\mathcal{O}	
witness whereof said Fratt's Land Company, a Minnesota partnership, had by its partners this 13 minesota partnership, had been been been witnessed,	nas caused these presents to be
igned: Fratt's Land Company	
Frank M. Frallalore	, its <u>Partner</u>

WATER WORKS SECOND ADDITION

COUNTY OF Ramsey			
he foregoing instrument was acknow	ledged before me this $3^{\frac{14}{12}}$ da	y of October	, 199 <u>-9</u> ,
y Michael J. Harris			
		Janet Lindgren	_, Secre
levices, of the E	loard of Water Commissioners of	the City of Saint Paul, a Minne	esota
unicipal corporation, on behalf of s	aid corporation.		
•	Shirley	a. Jones	
· Control of the cont	/	am sey County, Minne	sota.
<u> </u>	My Commission Exp	pires January 31, 2007	D. C.
SMIRLEY A. JONES NOTARY PUBLIC-MINICESTA RAMSEY COUNTY			

			9
			,
TATE OF MINNESOTA			
OUNTY OF Ramsey			
ne foregoing instrument was acknown was acknown	ledged before me this 12th do	ay of October	, 199 <u>£</u> ,
0 1 = 7	. President	$\mathcal{L}_{\mathcal{L}}}}}}}}}}$	7:
	rn, Inc., a Minnesota corporation,		
Sec. / Treas of Dave Sec. / Treas of Dave SHIRLEY A. JONES WOTARY PUBLIC-MINNESOTA RAMSEY COUNTY	Inc., a Minnesota corporation, Sheiler Notary Public,	on behalf of said corporation. (C. Cones County, Minne	esota.
Sec. / Tress. of Dave Shirley A. Jones BOTARY PUBLIC-MINNESOTA	rn, Inc., a Minnesota corporation,	on behalf of said corporation. (C. Cones County, Minne	esota.
Sec. / Trusa, of Dave SHIRLEY A. JONES MOTARY PUBLIC-MINNESOTA RAMSEY COUNTY My Comm. Expires Jan. 31, 2000	Inc., a Minnesota corporation, Sheiler Notary Public,	on behalf of said corporation. (C. Cones County, Minne	esota.
Sec. / Trusa, of Dave SHIRLEY A. JONES MOTARY PUBLIC-MINNESOTA RAMSEY COUNTY My Comm. Expires Jan. 31, 2000	Inc., a Minnesota corporation, Sheiler Notary Public,	on behalf of said corporation. (C. Cones County, Minne	esota.
Sec. Trusa, of Dave SHIRLEY A. JONES BOTARY PUBLIC-MINNESOTA RAMSEY COUNTY My Comm. Expires Jan. 31, 2000	Inc., a Minnesota corporation, Sheiler Notary Public,	on behalf of said corporation. (C. Cones County, Minne	esota.
Sec. Trusa, of Dave SHIRLEY A. JONES BOTARY PUBLIC-MINNESOTA RAMSEY COUNTY My Comm. Expires Jan. 31, 2000	Inc., a Minnesota corporation, Sheiler Notary Public,	on behalf of said corporation. (C. Cones County, Minne	esota.
Sec. / Trusa, of Dave SHIRLEY A. JONES MOTARY PUBLIC-MINNESOTA RAMSEY COUNTY My Comm. Expires Jan. 31, 2000	Inc., a Minnesota corporation, Sheiler Notary Public,	on behalf of said corporation. (C. Cones County, Minne	esota.
Sec. Trusa, of Dave SHIRLEY A. JONES BOTARY PUBLIC-MINNESOTA RAMSEY COUNTY My Comm. Expires Jan. 31, 2000	Inc., a Minnesota corporation, Sheiler Notary Public,	on behalf of said corporation. (C. Cones County, Minne	esota.
Sec. / Truss. of Dave SHIRLEY A. JONES MOTARY PUBLIC-MINNESOTA RAMSEY COUNTY My Comm. Expires Jan. 31, 2000	Inc., a Minnesota corporation, Sheiler Notary Public,	on behalf of said corporation. (C. Cones County, Minne	esota
Sec. Tress. of Dave SHIRLEY A. JONES BOTARY PUBLIC-MINNESOTA RAMSEY COUNTY My Comm. Expires Jan. 31, 2000	Inc., a Minnesota corporation, Sheiler Notary Public,	on behalf of said corporation. (C. Cones County, Minne	esota.
Sec. Tresa, of Dave SHIRLEY A. JONES MOTARY PUBLIC-MINNESOTA RAMSEY COUNTY My Comm. Expires Jan. 31, 2000 MOTATE OF MINNESOTA COUNTY OF Tress COUNTY OF Tress COUNTY OF Tress MINNESOTA	Inc., a Minnesota corporation, Sheile Notary Public, My Commission Exp	on behalf of said corporation. County, Minne Spires	
Sec. Treas of Dave SHIRLEY A. JONES WOTARY PUBLIC-MINNESOTA RAMSEY COUNTY My Courter. Expires Jan. 31, 2000 STATE OF MINNESOTA COUNTY OF Jamse The foregoing instrument was acknown.	Notary Public. My Commission Expenses the second corporation, and the second corporation corporation corporation, and the second corporation corporat	on behalf of said corporation. County, Minne Spires 31, 200	, 199 ,2 ,
Sec. Treas of Dave SHIRLEY A. JONES WOTARY PUBLIC-MINNESOTA RAMSEY COUNTY My Courter. Expires Jan. 31, 2000 STATE OF MINNESOTA COUNTY OF Jamse The foregoing instrument was acknown.	Notary Public. My Commission Expenses the second corporation, and the second corporation corporation corporation, and the second corporation corporat	on behalf of said corporation. County, Minne Spires 31, 200	, 199 ,2 ,
Sec. Treas of Dave SHIRLEY A. JONES BOTARY PUBLIC-MINNESOTA RAMSEY COUNTY My COMM. Expires Jan. 32, 2000 BOUNTY OF Jamsey The foregoing instrument was acknowly Trank M. Frattalone	Notary Public. My Commission Expenses the second corporation, and the second corporation corporation corporation, and the second corporation corporat	ay of October and by Tony 7. A	, 1992,
Sec. Treas of Dave SHIRLEY A. JONES BOTARY PUBLIC-MINNESOTA RAMSEY COUNTY My COMM. Expires Jan. 32, 2000 BOUNTY OF Jamsey The foregoing instrument was acknowly Trank M. Frattalone	Notary Public. My Commission Expenses Wedged before me this 13 the	ay of October and by Tony 7. A	, 1992,
SEC. Treas, of Dave SHIRLEY A. JONES BOTARY PUBLIC-MINNESOTA RAMSEY COUNTY By Cottom. Expires Jan. 31, 2000 STATE OF MINNESOTA COUNTY OF Jamsey The foregoing instrument was acknown of the foregoing instrument was acknown of Fratte	Notary Public. My Commission Expenses Wedged before me this 13 the	ay of October and by Tony 7. Interesting on behalf of said positions.	, 1992,
SHIRLEY A. JONES ***********************************	Notary Public. My Commission Exp Veledged before me this 13 th decomposition. Shuiter Notary Public. My Commission Exp Veledged before me this 13 th decomposition. Shuiter Shuiter Shuiter A shuiter Shuiter Shuiter A shuiter	ay of October and by Tony 7. Interesting on behalf of said positions.	, 1992,
SHIRLEY A. JONES THE OF MINNESOTA COUNTY OF Jamsey the foregoing instrument was acknowly James M. Jatlalone Partner SHIRLEY A. JONES SHIRLEY A. JONES SHIRLEY A. JONES SOTARY PUBLIC-MINNESOTA	Notary Public, My Commission Experience 's Land Company, a Minnesota policy of the Month of the	ay of October and by Tony 7. And the partnership, on behalf of said policy County, Minnesota.	, 1992,
SEC. Treas, of Dave SHIRLEY A. JONES WOTARY PUBLIC-MINNESOTA RAMSEY COUNTY My Comm. Expires Jan. 31, 2000 NOUNTY OF Jamsey the foregoing instrument was acknown Y Jrank M. Jattalone Partner of Fratt SHIRLEY A. JONES NOTARY PUBLIC-MINNESOTA RAMSEY COUNTY SHIRLEY A. JONES SHIRLEY A. JONES ROTARY PUBLIC-MINNESOTA RAMSEY COUNTY	Notary Public, My Commission Experience 's Land Company, a Minnesota policy of the Month of the	ay of October and by Tony 7. And the partnership, on behalf of said policy County, Minnesota.	, 1992,
SHIRLEY A. JONES SHIRLEY A. JONES SOUTH PUBLIC HINNESOTA THATE OF MINNESOTA COUNTY OF Jansey The foregoing instrument was acknown by Jank M. Jatlalone Fasture SHIRLEY A. JONES MOTARY PUBLIC HINNESOTA Of Fratter Of Fratter Of Fratter NOTARY PUBLIC HINNESOTA RAMSEY COUNTY RAMSEY	Notary Public, My Commission Experience 's Land Company, a Minnesota policy of the Month of the	ay of October and by Tony 7. And the partnership, on behalf of said policy County, Minnesota.	, 1992,


W. BROWN LAND SURVEYING, INC.

I hereby certify that I have surveyed and platted the property described on this plat as WATER WORKS SECOND ADDITION; that this plat is a correct representation of the survey; that all distances are correctly shown on the plat in feet and hundredths of a foot; that all monuments have been correctly placed in the ground as shown; that the outside boundary lines are correctly designated on the plat; and there are no wet lands as defined in Minnesota Statutes, Section 505.02, Subd. 1, or public highways to be designated other than as shown on this plat.

Minnesota License No. 15230

STATE OF MINNESOTA COUNTY OF Hennepin


The foregoing Surveyor's Certificate was acknowledged before me this 23 day of Extender 199 9 by Woodrow A. Brown, a Licensed Land Surveyor.



Notary Public, Hennepin __County, Minnesota. My Commission Expires January 31, 2005

City of Little Canada

We do hereby certify that on the 22 rday of November of the City of Little Canada, Minnesota, approved this plat. All monuments will be set as specified by the City Council and as stated on this plat, according to Minnesota Statutes, Section 505.02, Subd. 1.



Taxes payable in the year <u>1999</u> on the land herein described have been paid, also there are no delinquent taxes and transfer entered this <u>alst</u> day of October ,1999.

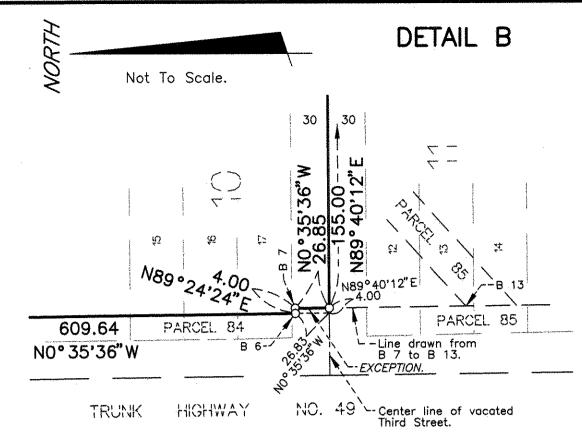
Pursuant to Minnesota Statutes, Section 383A.42, this plat has been examined and is approved this <u>287</u> day of <u>october</u>, 199<u>9</u>, and the conditions of Minnesota Statutes, Section 505.03, Subdivision 2, have been fulfilled.

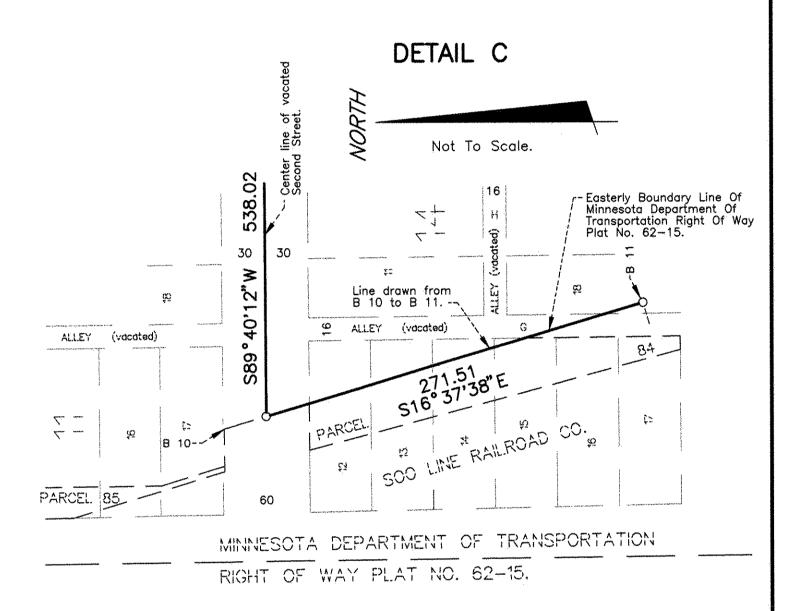
Ramsey County Surveyor

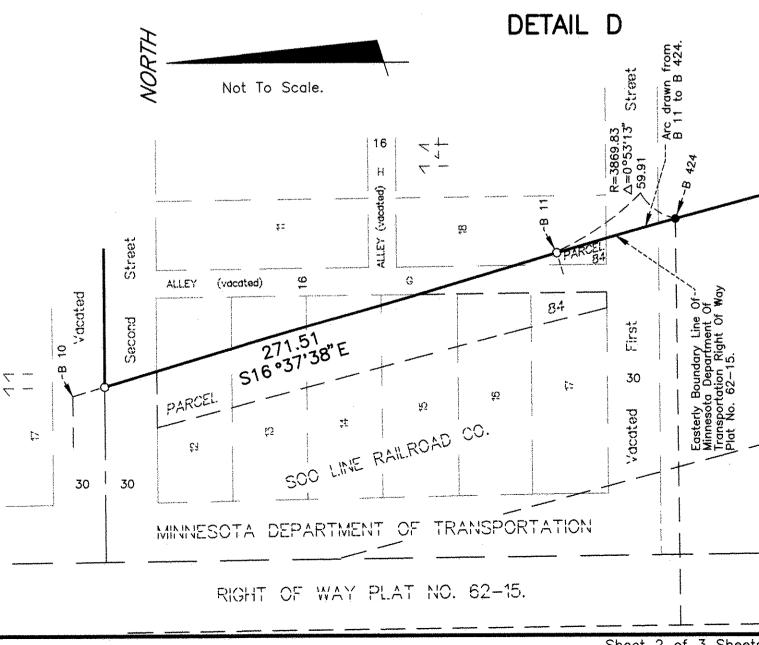
County Recorder County of Ramsey, State of Minnesota

I hereby certify that this plat of WATER WORKS SECOND ADDITION was filed in the office of the County Recorder for public record on this 8^{TH} day of NOVEMBER, 199 q, at 1:00 o'clock A.M., and was duly filed in Book 115 of Plats, Pages 39, 40 and 41, as Document Number 3284436

Deputy County Recorder







Sheet 2 of 3 Sheets

