KNOW ALL PERSONS BY THESE PRESENTS: That the City of New Brighton, a Minnesota municipal corporation, fee owner, of the following described property situated in the City of New Brighton, County of Ramsey, State of Minnesota:

The East 260 feet of that part of the Southwest Quarter of the Northeast Quarter of Section 29, Township 30, Range 23, lying West of the West line of the Minnesota Belt Line Railway Right-of-Way and Northerly of State Trunk Highway 8, except the North 30 feet thereof;

and

OUTLOT J, MIDTOWN VILLAGE.

Has caused the same to be surveyed and platted as MIDTOWN VILLAGE 3RD ADDITION, and does hereby dedicate to the public for public use forever the public way and the drainage and utility easements as shown on this plat.

In witness whereof said City of New Brighton, has caused these presents to be signed by its proper officers this ______ day of ______ ___, 20**____**.

Signed:/City of New Brighton Oaling (ohnion Valerie Johnson, Mayør

state of <u>Minnezofa</u> COUNTY OF <u>Ramsey</u>

Devin Massopust, Çity Manager

The foregoing instrument was acknowledged before me this 1900 day of December, 2020, by Valerie Johnson, Mayor and by Devin Massopust, City Manager of the City of New Brighton, a Minnesota municipal corporation, on behalf of the corporation.

Signature Notary Public, <u>Bamsen</u> County, <u>Minnesota</u> My Commission Expires January 31, 3021 Signature

SURVEYORS CERTIFICATION

I, Max L. Stanislowski, Licensed Land Surveyor, do hereby certify that I have surveyed or directly supervised the survey of the property described on this plat; prepared this plat or directly supervised the preparation of this plat; that this plat is a correct representation of the boundary survey; that all mathematical data and labels are correctly designated on this plat; that all monuments indicated on this plat will be correctly set within one year; that all water boundaries and wet lands, as defined in Minnesota Statutes, Section 505.01, Subd. 3, as of the date of the surveyor's certification are shown and labeled on this plat; and all public ways are shown and labeled on this plat.

Dated this <u>97</u>^H day of <u>VECEMBER</u>, 20<u>20</u>.

.

the I. Anntowski

Max L. Stanislowski, Licensed Land Surveyor Minnesota License No. 48988

STATE OF MINNESOTA COUNTY OF HENNEPIN


The foregoing instrument was acknowledged before me this 97H day of DECEMBER, 2020, by Max L. Stanislowski, a Licensed Land Surveyor.

mi. Signature

SHAMON F. MORIN' Printed Name, Notary

Notary Public, Hennepin County, Minnesota My Commission Expires January 31, 2025

MIDTOWN VILLAGE 3RD ADDITION



.

CITY OF NEW BRIGHTON, MINNESOTA

We do hereby certify that on the <u>14</u> day of <u>December</u>, 20 20 Also, the conditions of Minnesota Statutes, Section 505.03, Subd. 2, have been fulfilled.

: Balanie Cohnten Valerie Johnson, Mayor

Nervin - assopuret Devin Massopust, City Mahager

PROPERTY TAX, RECORDS AND ELECTION SERVICES DEPARTMENT

Pursuant to Minnesota Statutes, Section 505.021, Subd. 9, taxes payable Minnesota Statutes, Section 272.12, there are no delinquent taxes and trans

Christopher A. Samuel, Ramsey County Auditor/Treasurer By: _____

COUNTY SURVEYOR

Pursuant to Minnesota Statutes, Section 383A.42, this plat has been approve

DANIEL D. BAAR Daniel D. Baar, LS, Ramsey County Surveyor

J.C. STEPHANE J DEPVTY CONA

COUNTY RECORDER, County of Ramsey, State of Minnesota

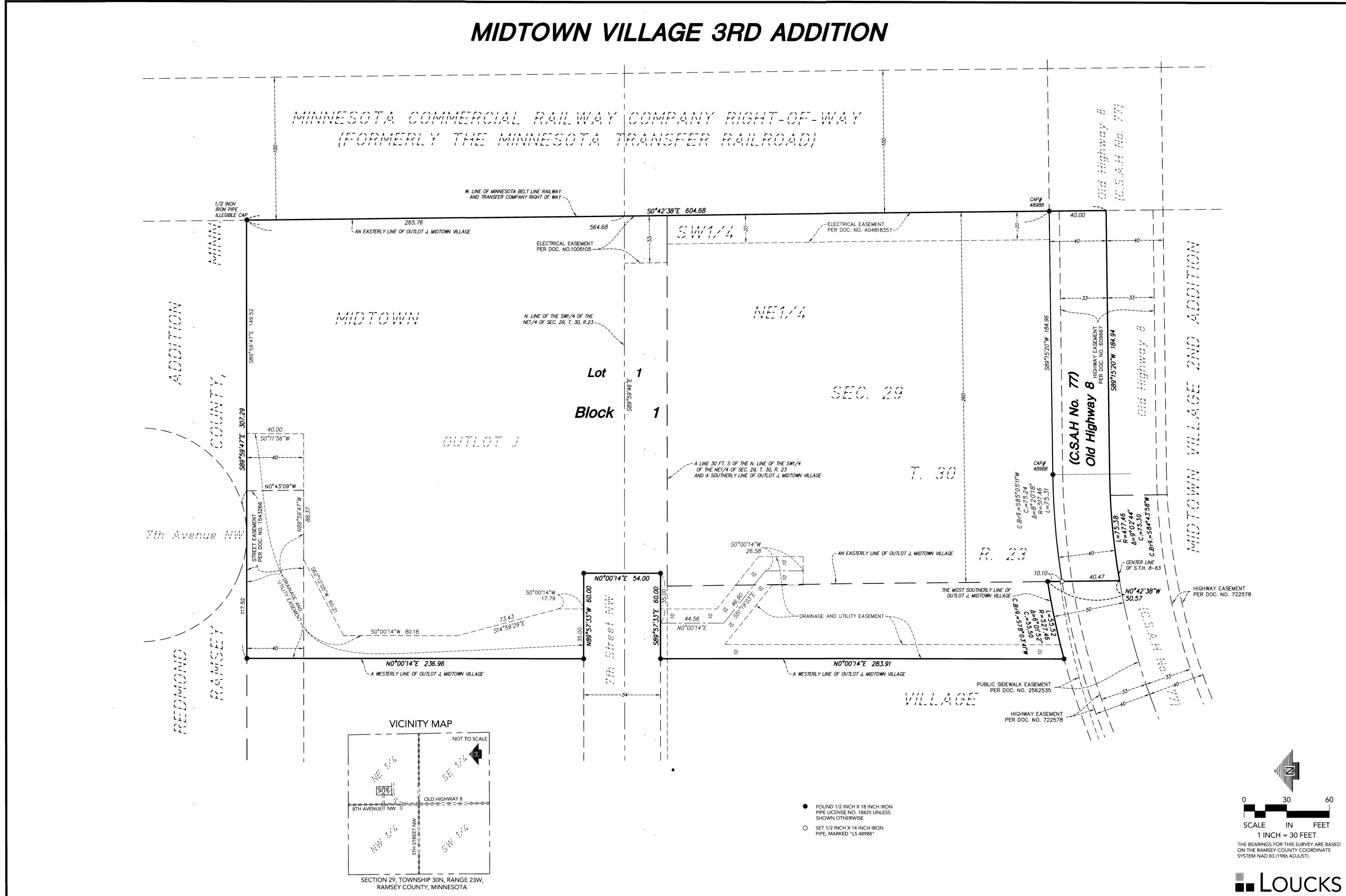
Deputy County Recorder


-

in the year 20_ 20 on the land hereinbefore described have been paid. Also, pursuant to fer entered this _ 24 ¹¹ day of _ Dece
, Deputy
ed this 24th day of DECEMBER , 2020. MA ROBERT TY SURVETOR
as recorded in the office of the County Recorder for public record on this <u>24</u> , day of s duly filed in Book 139 , as Document

, 20_**20**, the City Council of the City of New Brighton, Minnesota approved this plat.







SHEET 2 OF 2 SHEETS